Please see the BUS PLATFORM MAP on the right-hand side page



Hakuba (Hakuba Village)

Hakuba features lovely scenery with a series of mountains in the 3,000m range. Visitors can enjoy skiing in the winter, as well as a variety of activities all year round.





Tateyama Kurobe Alpine Route (Omachi City-Tateyama Town)

Along the route, visitors can view dynamic scenery against the backdrop of the mountains of the Northern Alps, including Kurobe Dam, which is one of the largest dams in the country.

Nagano Bus Ogizawa (Kurobe Alpine Route)



Kamikochi (Matsumoto City)

This is a spot with picturesque mountains that are representative of Japan located in a corner of the Northern Alns It features pure rivers and ponds and

Nagano = Kamikochi



Matsumoto Castle (Matsumoto City)

This is the oldest castle of the five structure / six story castle towers that still exist in Japan. It has been designated a national treasure.

Nagano Matsumoto ■ Matsumotojo

To Matsumoto,

Obasute (Chikuma City) The terraced paddy rice fields built

in a step-wise pattern on the sloping

country's important cultural scenes.

Nagano — Obasute



Toyama,Kanazawa



Togakushi Jinja Shrine

The rear shrine with a row of cedar trees lining

the road approaching it is mysterious and has

a 2,000-year long history. Moreover, Togakushi

Zenkoji Temple

Zenkoji Temple is visited by numerous worshippers from all around Japan. The

main temple building is an enormous

structure that was rebuilt in 1707, and

Nagano 1 4 = Zeko ji Daimon

Nagano

Ueda Castle (Ueda City)

This castle was built by Sanada Masayuki, a

military commander during Japan's Warring

States Period. This noteworthy castle repelled

two attacks from Tokugawa's massive army.

Nagano JR Hokuriku Shinkansen Ueda

(Nagano City)

also features the Togakushi Ninja Village.

Nagano Okusha

(Nagano City)

Cherry Blossoms of Takada Castle (Joetsu City)

During the course of the Takada Castle Cherry Blossom Viewing for 1 Million People, which is considered one of the three greatest views of cherry blossoms at night in Japan, the trees are lit-up to produce a wondrous spectacle.

JR Hokuriku Shinkansen

Nagano — Joetsumyoko



To Tokamachi

(liyama City)

From the end of April until mid-May, flowering fields of canola that shine a brilliant golden hu extend out against the backdrop of the Chikuma iver and the lingering snow on the mountains.

Shinano Railway Kita-Shinano Line Nagano Hilling

Yunoiriso-Iriguchi

liyama



Here visitors can enjoy a variety of winter sports given the outstanding quality of the snow here. The downtown area of the village is dotted with 13 elegant public bathhouses (Sotoyu).

Nagano 24 = Nozawa-Onsen



Fruits Picking (Nagano City,Suzaka City,etc)

The surrounding areas around the cities of Nagano and Suzaka are famous as growing regions for delicious fruits. Visitors can enjoy picking fruits such as apples and grapes.

Obuse

(Obuse Town) Nagano

Paintings by Katsushika Hokusai, who was a worldrenowned ukiyo-e artist, still remain in the town. It is also famous for making chestnut pastries.

NaganoDentetsu Line

Nagano # # Obuse

Snow Monkey Park (Yamanouchi Town)

This park is famous for its monkeys that bathe in the hot springs, and is visited by people from around the world.

Nagano Dentetsu Line Nagano Hilling Yudanaka Eus Kanbayashi-Onsen

···Jigokudani-Yaen-Koen



Ueda Matsushiro Castle (Nagano City)

During the Battles of Kawanakajima waged between Takeda Shingen and Uesugi Kenshin, two military commanders during the Warring States Period, this astle was built by Takeda's side. It later changed

Nagano 3 Matsushiro

Sakudaira

KARUIZAWA PRINCE SHOPPING PLAZA This is an enormous outlet mall located

in one of Japan's most famous summer resorts in front of the Karuizawa Station.

JR Hokuriku Shinkansen

Nagano Karuizawa



To Tokyo

Hotel Metropolitan Nagano

Located in a convenient location for sightseeing with easy access to transportation. We provide hospitality to everyone.









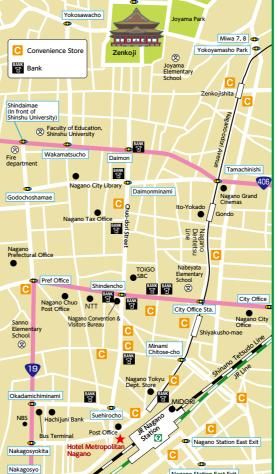
HOTEL METROPOLITAN NAGANO JR-EAST

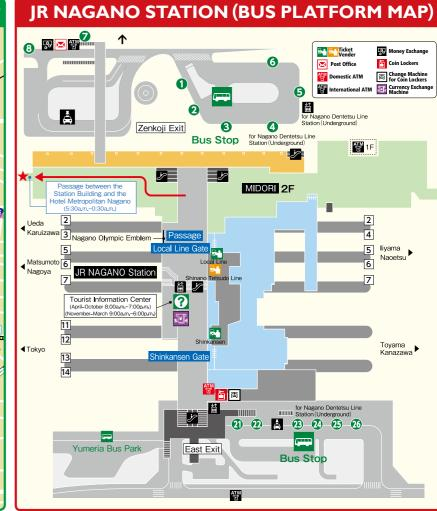
1346, Minami-ishido-cho, Nagano city, Nagano Japan 380-0824 TEL +81-26-291-7000 FAX +81-26-291-7007

E-mail:shuku@metro-n.co.jp http://www.hotelmetropolitan-nagano.ip.

GDS Access Code	
Sabre	JR 67668
Amadeus	JR QNGMNH
Galileo	JR 19150
Worldspan	JR 80208

NAGANO STATION AREA MAP

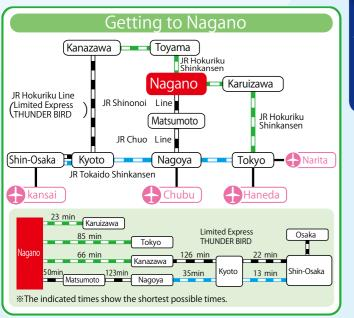


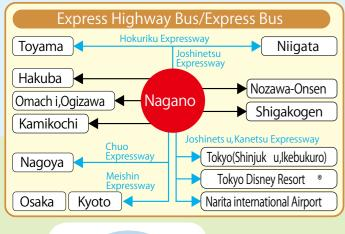


*All photos are images. *The information in this pamphlet is current as of March 2016.

Focusing mainly on Nagano Prefecture Regional Map

Nagano City, which was the host city for the 1998 Winter Olympics, is located square in the middle of Japan. The capital of Tokyo is to its southeast, Nagoya is to its southwest, and it also connects to Kyoto and Osaka in this direction. It also connects to Niigata to the northeast and Toyama and Kanazawa to its northwest. Travelers can conveniently travel to a variety of different places by train or express highway bus. They can also fully enjoy traveling in Japan by making the rounds to the tourist attractions in different regions.





Osaka





Features World Cultural Heritage sites.



, トヨタ産業技術記念館 提供

*All photos are images. *The information in this pamphlet is current as of March 2016